

Forward Looking Statements

This presentation contains statements which constitute "forward-looking information" within the meaning of applicable securities laws, including statements regarding the plans, intentions, beliefs and current expectations of Magna Terra Minerals Inc. with respect to future business activities and operating performance. Forward-looking information is often identified by the words "may", "would", "could", "should", "will", "intend", "plan", "anticipate", "believe", "estimate", "expect" or similar expressions and include information regarding: (i) the amount of future production over any period; (ii) assumptions relating to revenues, operating cash flow and other revenue metrics set out in the Company's disclosure materials; and (iii) future exploration and development plans.

Investors are cautioned that forward-looking information is not based on historical facts but instead reflect management's expectations, estimates or projections concerning future results or events based on the opinions, assumptions and estimates of management considered reasonable at the date the statements are made. Although Magna Terra believes that the expectations reflected in such forward-looking information are reasonable, such information involves risks and uncertainties, and undue reliance should not be placed on such information, as unknown or unpredictable factors could have material adverse effects on future results, performance or achievements of the combined company. Among the key factors that could cause actual results to differ materially from those projected in the forward looking information are the following: the requirement for additional funding for development and exploration; the fluctuating price of gold; success of exploration, development and operations activities; health, safety and environmental risks and hazards; uncertainty in the estimation of mineral reserves and mineral resources; replacement of depleted mineral reserves; the potential of production and cost overruns; obligations as a public company; risks relating to government and taxation regulation; volatility in the market price of the Company's securities; risks relating to title and First Nations; risks relating to the construction and development of new mines; risks relating to the dependence of the Company on outside parties and key management personnel; and risks in the event of a potential conflict of interest.



Jackson's Arr



Investment Highlights









Atlantic Canada - hotbed for Gold Exploration





Quality Exploration Assets with Scale



A Proven Discovery Team





First Mover

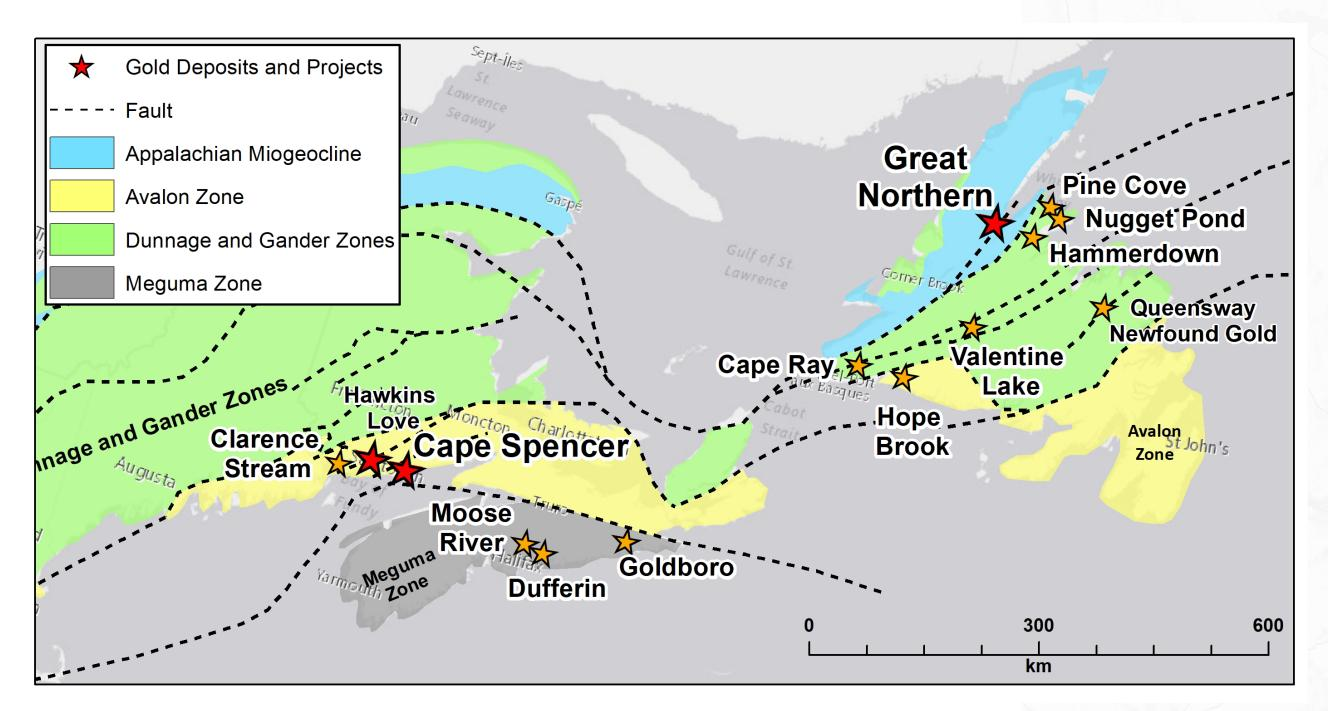




Compelling Valuation



Atlantic Canada – Emerging Gold District



We have the experience to find, develop and operate mines – 20 years operating in Atlantic Canada

100% Ownership in *3 District Scale* Gold Projects in top tier jurisdictions of Newfoundland and New Brunswick

523 m

Mineral Resources open for expansion and drill ready targets

405,000 ounce global Inferred Resources (NI 43-101 Compliant) plus 83,000 Oz Historic Resource

Projects situated in similar rocks and geological environments to Marathon Gold's Valentine Lake Project (5.06 Moz - 3.96 Moz M+I, 1.10 Moz Inf) and Galway Metals' Clarence Stream Project (2.25 Moz - 0.92 Moz Ind, 1.33 Moz Inf)

Pollards Point
Management with a track record for discovery and resource growth

Same team (Signal Gold) that grew the Goldboro Deposit (NS) from 0.83 to 3.1 Moz



A Proven Discovery Team



Lewis Lawrick

President and CEO &

Director



Bill Francis, CPA, CA

CFO



Dr. Michael Byron Director



Patricia Kajda **Director**



Paul McNeill, PGeo

Technical Adviser



kson's Arm

Coney Arm

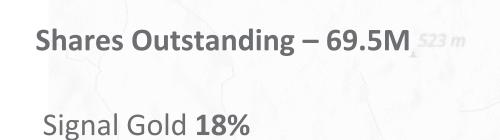




Gernot Wober Director



Tight Share Structure - Strong Sponsorship



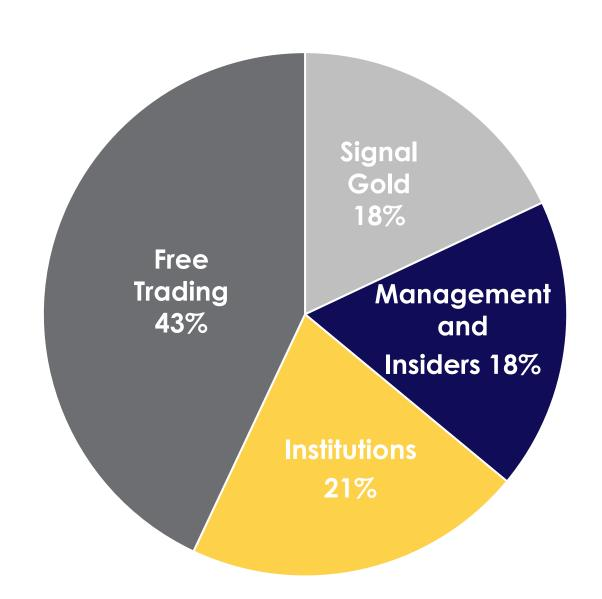
Management and Insiders 18%

Institutions and High Net Worth Investors 21%

Warrants and Options Outstanding

Warrants – 10.1M @ avg strike of \$0.15

Options – 5.9M @ avg strike of \$0.135





Free trading float only 43% of stock in issue



Coney Arm

NI43-101 Resource Base

TSXV: MTT

Mineral Resources					
Deposits	Cut-Off (Au g/t)	Category	Tonnes	Grade (g/t)	Ounces
Rattling Brook*	1.0	Inferred	5,460,000	1.45	255,000
Cape Spencer Pit Zone**	0.5	Inferred	990,000	1.71	54,000
Cape Spencer Northeast Zone**	2.5	Inferred	740,000	4.07	96,000
Total					405,000
	Historic Mine	ral Resoui	rces		
Deposits	Cut-Off (Au g/t)	Category	Tonnes	Grade (g/t)	Ounces
Thor Deposit^	1.0	Indicated	937,000	2.09	63,000
	1.0	Inferred	350,000	1.79	20,000

Mineral Resources are not Mineral Reserves and do not have demonstrated economic viability. All Mineral Resource Estimates were prepared in accordance with NI 43-101 and the CIM Standards (2014).

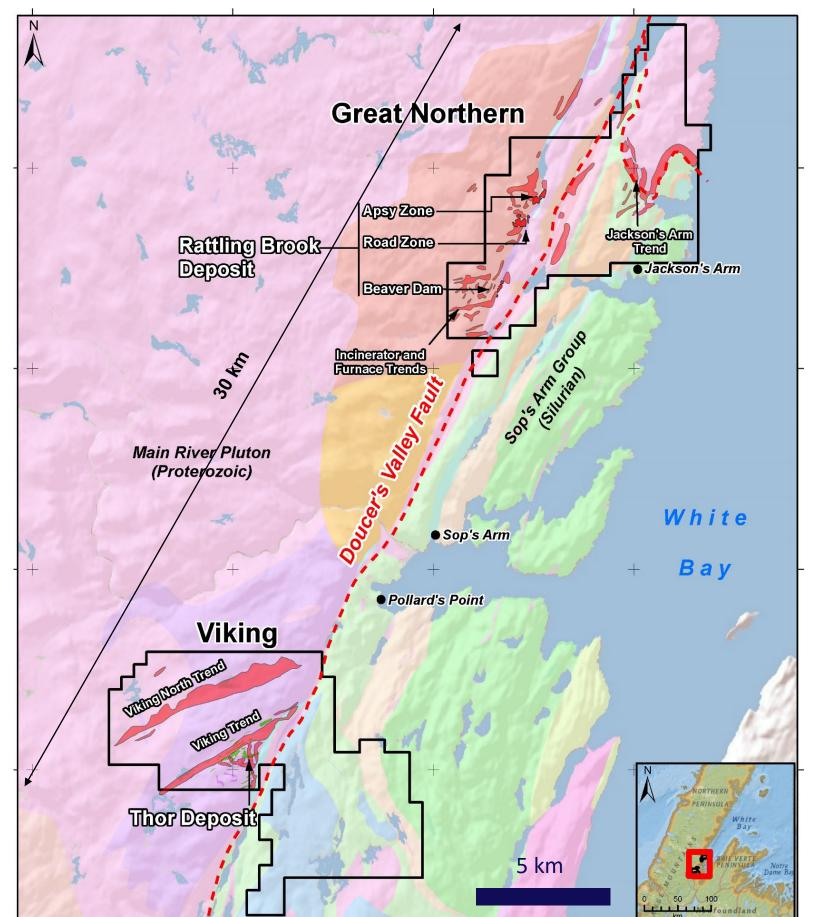


^{*} The Mineral Resource Estimate regarding the Great Northern Project refers to the technical report: "NI 43-101 Technical Report and Updated Mineral Resource Estimate on the Rattling Brook Gold Deposit, Great Northern Project, White Bay Area, Newfoundland, Canada", (the "Great Northern Report") with an effective date of January 23, 2019, and authored by Matthew Harrington, P.Geo. (Independent Qualified Person) and Michael Cullen, P.Geo. (Independent Qualified Person).

^{**} The Mineral Resource Estimate quoted regarding the Cape Spencer Project refers to the technical report: "NI 43-101 Technical Report and Mineral Resource Estimate on The Cape Spencer Gold Deposit, Saint John County, New Brunswick, Canada", (the "Cape Spencer Report") with an effective date of January 23, 2019, and authored by Michael Cullen, P.Geo. (Independent Qualified Person), and Matthew Harrington, P.Geo. (Independent Qualified Person).

^The Historical Mineral Resource Estimate regarding the Viking Project (Thor Deposit) is taken from the technical report: "NI 43-101 Technical Report And Mineral Resource Estimate For The Thor Deposit, Viking Project, White Bay Area, Newfoundland and Labrador, Canada, Latitude 49o 42' N Longitude 57o 00' W" prepared for Anaconda Mining Inc. by David A. Copeland, P.Geo., Dr. Shane Ebert, P. Geo. and Gary Giroux, P. Eng. M.ASc., August 29, 2016. An Independent Qualified Person has not carried out sufficient work to classify this Historical Mineral Resource Estimate as current and Magna Terra is not considering this Mineral Resource Estimate to be current.

Flagship Great Northern Project



Exploration Stage Gold Project along the Doucer's Valley Fault; a significant geological control on and host to several gold deposits

Jackson's Arm

13,775 ha land package

Mineral Resources at Rattling Brook and Thor Deposits

30+ km cumulative strike potential along known gold-bearing faults

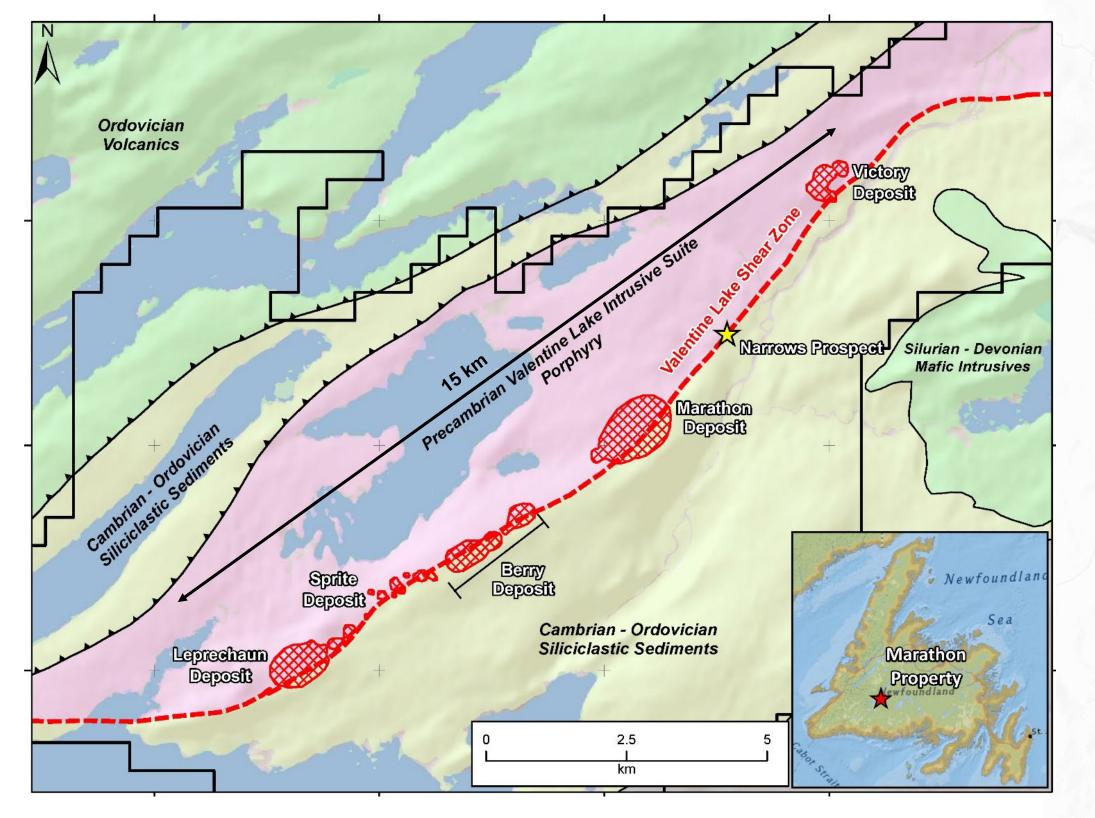
Pollards Point

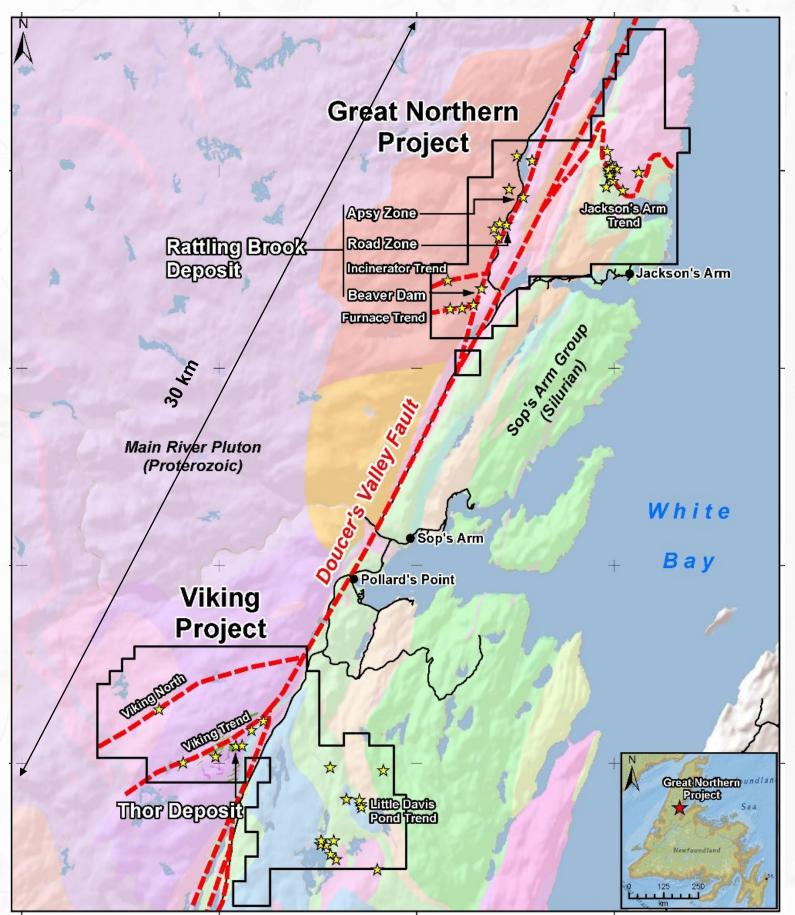
Several First Priority Targets for Near Term Discovery and Resource Expansion



Great Northern – Valentine Gold

Similar Geological Environment to Marathon Gold's Valentine Gold Project (5.06 Moz - 3.96 Moz M+I, 1.10 Moz Inf)





Great Northern – Rattling Brook Zone

Mineral Resources open along strike and down-dip Apsy, Road, and Beaver Dam Recent drilling at Apsy Zone

Historic drill intercepts include:

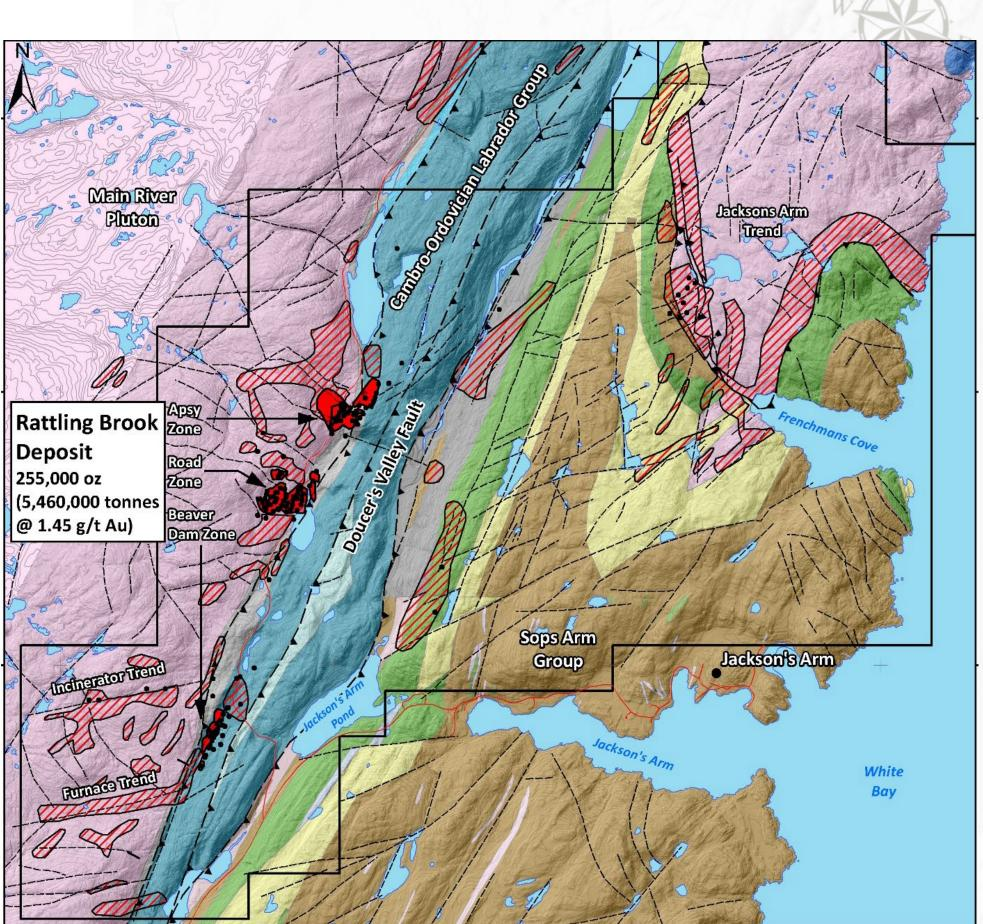
1.77 g/t Au over 74.4 m (TT 60 m), inc. 3.25 g/t Au over 22.7 m in JA-05-35

1.40 g/t Au over 84.6 m (TT 80 m), inc. 8.62 g/t Au over 2.5 m in JA-06-46

Sparse drilling outside of Resource Area

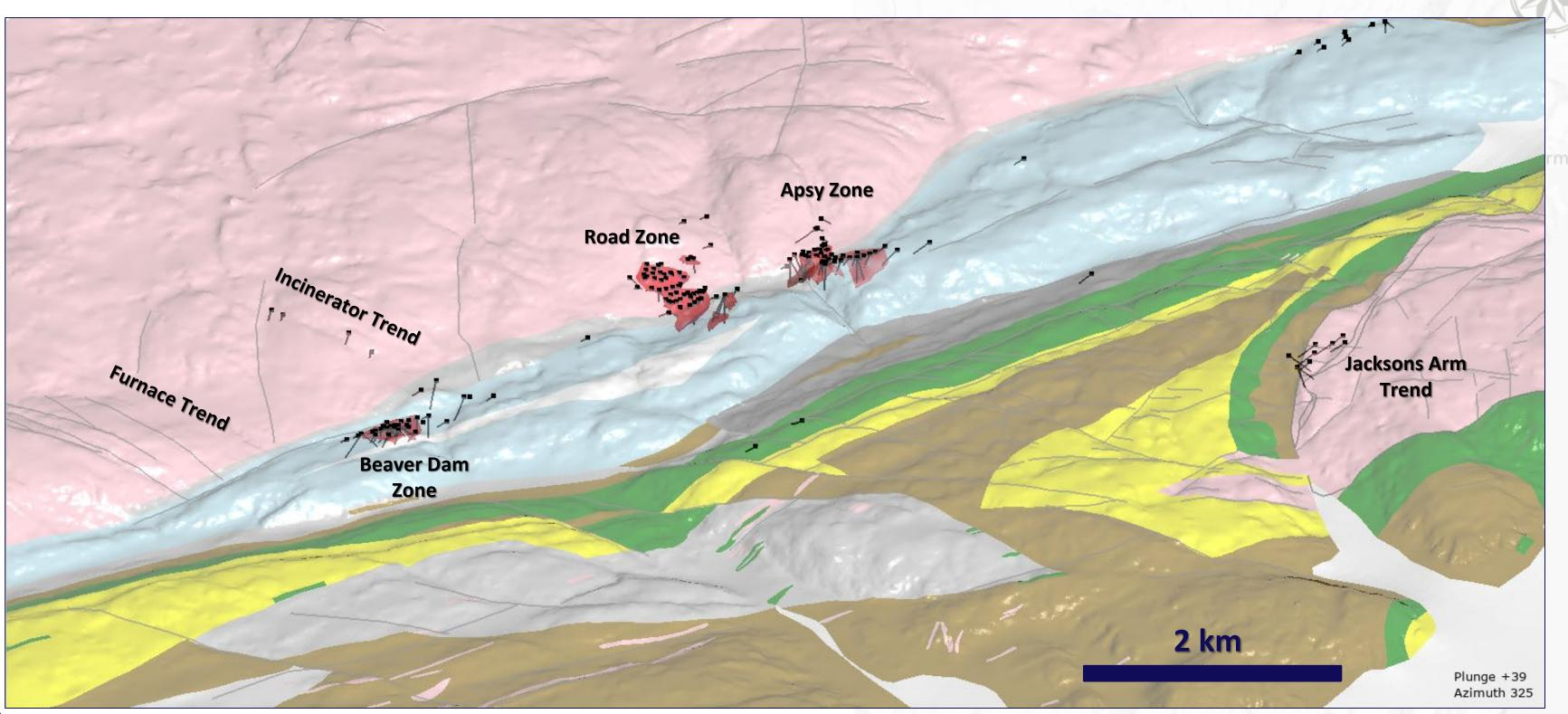
Several untested gold-bearing trends (E-W Faults) including the Incinerator and Furnace Trends





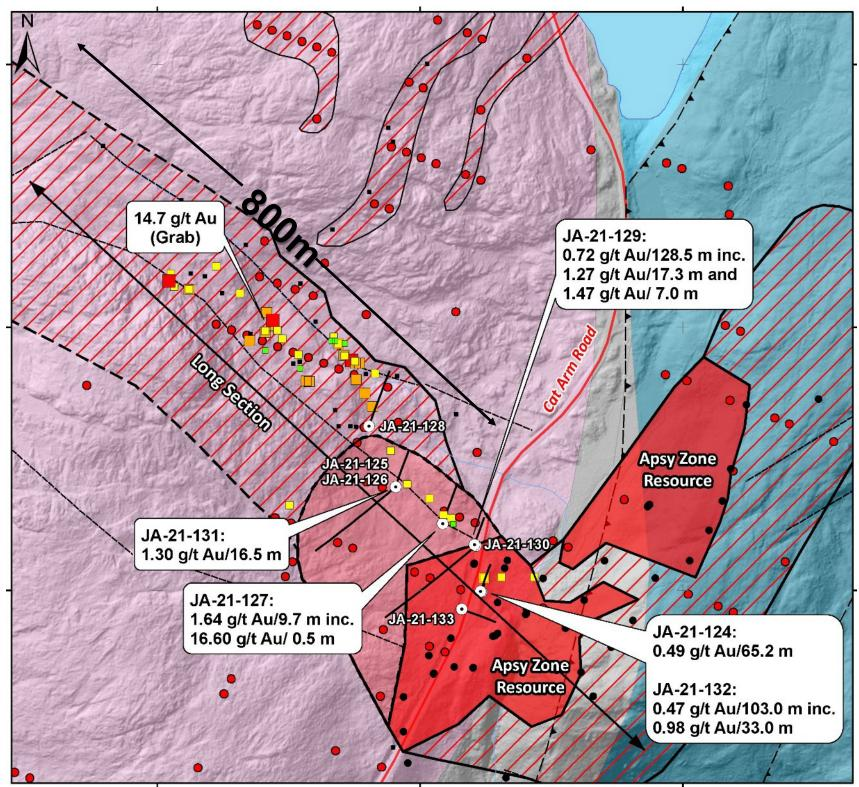
Coney Arm

Rattling Brook Mineral Resource





Apsy Zone Expansion Potential



Open along strike to the NW; Demonstrating Size Potential over 800+ m strike

Surface sampling includes assays up to 14.7 g/t Au

Key intersections from 2021 Drilling include:

1.30 g/t Au over 16.5 m (151.0 to 167.5 m; TT 7 m) in JA-21-131

1.64 g/t Au over 9.7 m (9.0 to 18.7 m; TT 9 m), inc. 16.60 g/t Au over 0.5 m in JA-21-127

0.72 g/t Au over 128.5 m (61.5 to 190.0 m; TT 45 m), inc. 1.27 g/t Au over 17.3 m and 1.47 g/t Au over 7.0 m in JA-21-129

0.47 g/t Au over 103.0 m (2.0 to 105.0 m; TT 95 m), inc. 0.98 g/t Au over 33.0 m in JA-21-133 (<u>VG from 95-96 m</u>)

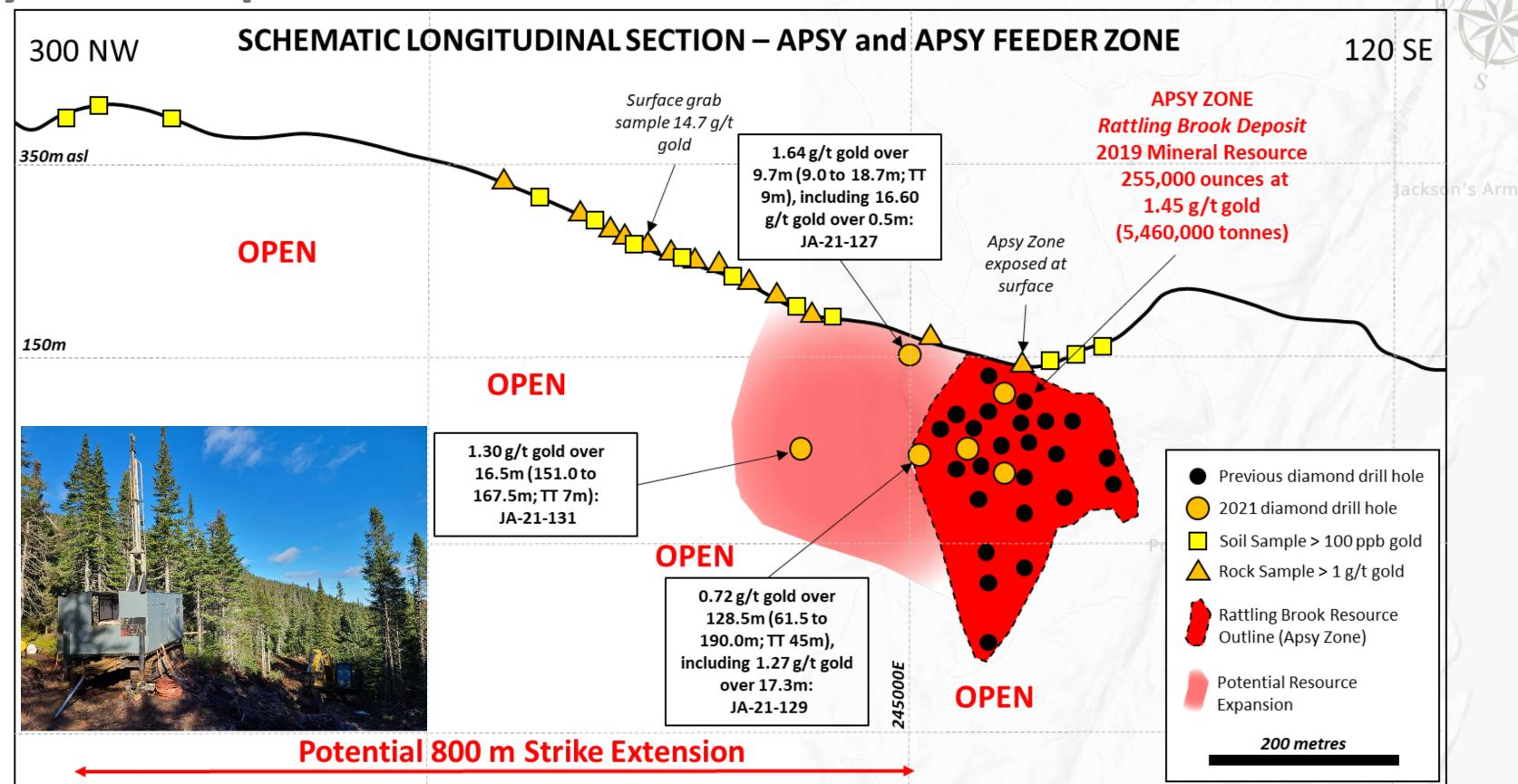
0.79 g/t Au over 26.4 m (121.0 to 147.4 m; TT 25 m), inc. 1.27 g/t Au over 8.4 m in JA-21-133



Apsy Zone Expansion Potential

MAGNA TERRA M I N E R A L S

TSXV: MTT



Apsy Zone – Intense Alteration



JA-21-131

Intense Potassic and Siliceous Alteration –
Stringer Py and Aspy (3-5%) with local
Hydrothermal Breccia

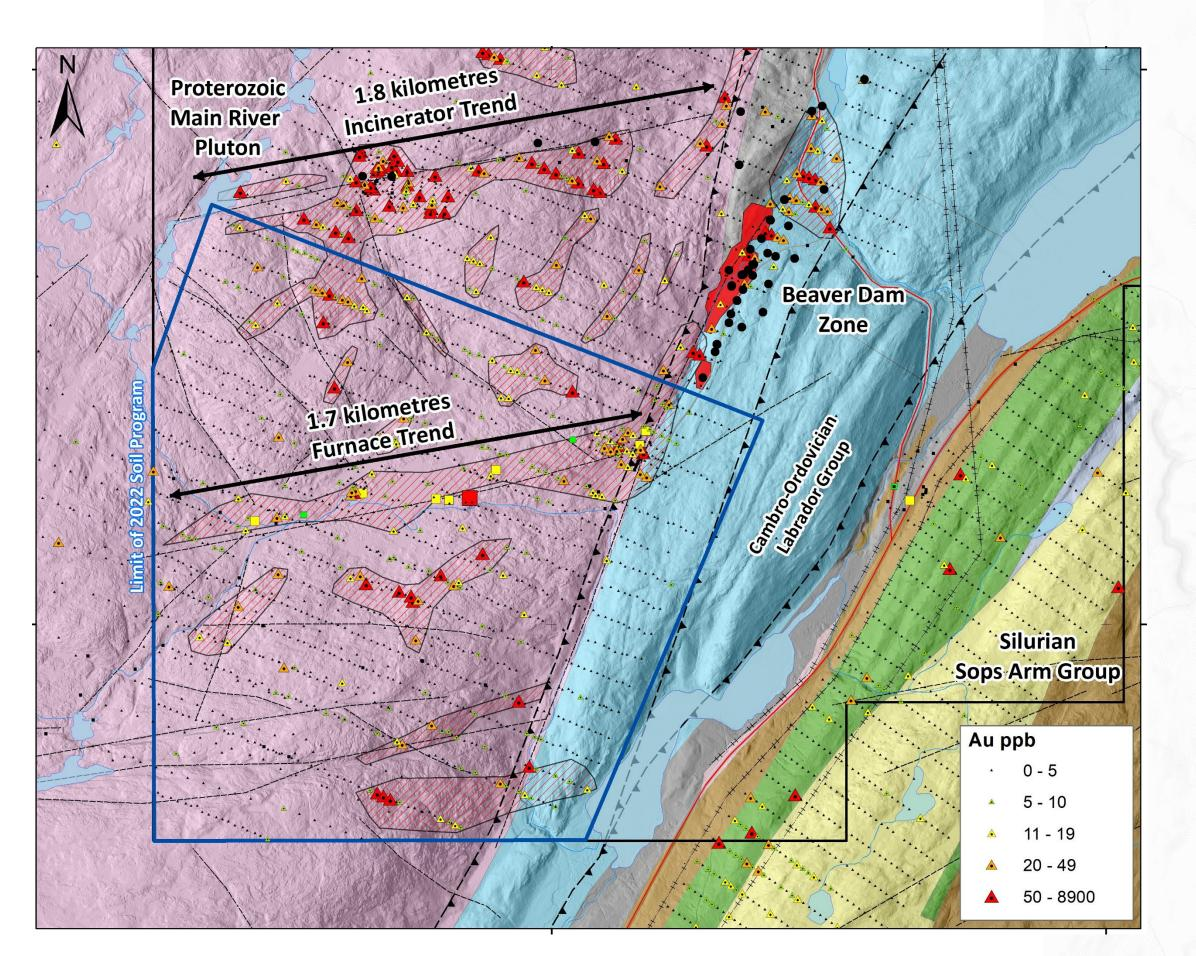
1.30 g/t Au over 16.5 m

Associated with Basal Shear/Fault





Incinerator and Furnace Trends



1.8 and 1.7 km long alteration zones along E-W Faults

523 m

Several sub-parallel faults to the south

Proximal to Beaver Dam Zone

Recent soil sampling south of Furnace outlined additional soil anomalies


Only 4 drill holes testing this area from 1980s

Pollards Point

Highlight Assays

- 2.32 g/t Au over 4.1 m in RB-41
- 1.06 g/t Au over 15.6 m in RB-39
- 1.00 g/t Au over 9.7 m in RB-37
- 1.78 g/t Au over 4.0 m in RB-35

Great Northern – Viking Zone



Exploration Stage Gold Project along the Doucer's Valley Fault; a significant geological control on and host to several gold deposits

lackson's Arm

13,775 ha land package

Mineral Resources at Rattling Brook and Thor Deposits

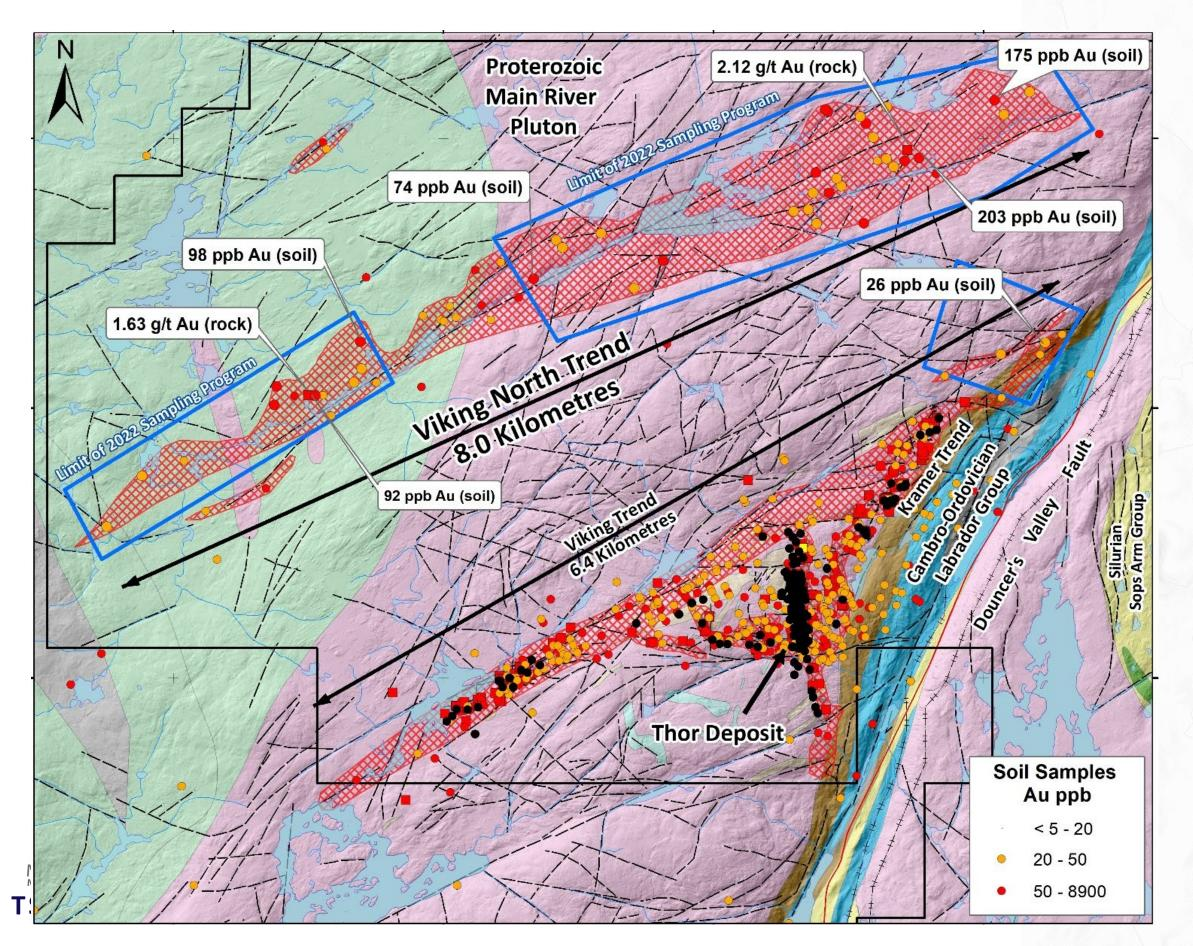
30+ km cumulative strike potential along known gold-bearing faults

Pollards Point

Several First Priority Targets for Near Term Discovery and Resource Expansion



Great Northern – Viking Zone



8-kilometre long east-west striking fault zone, sub-parallel to the Viking Trend

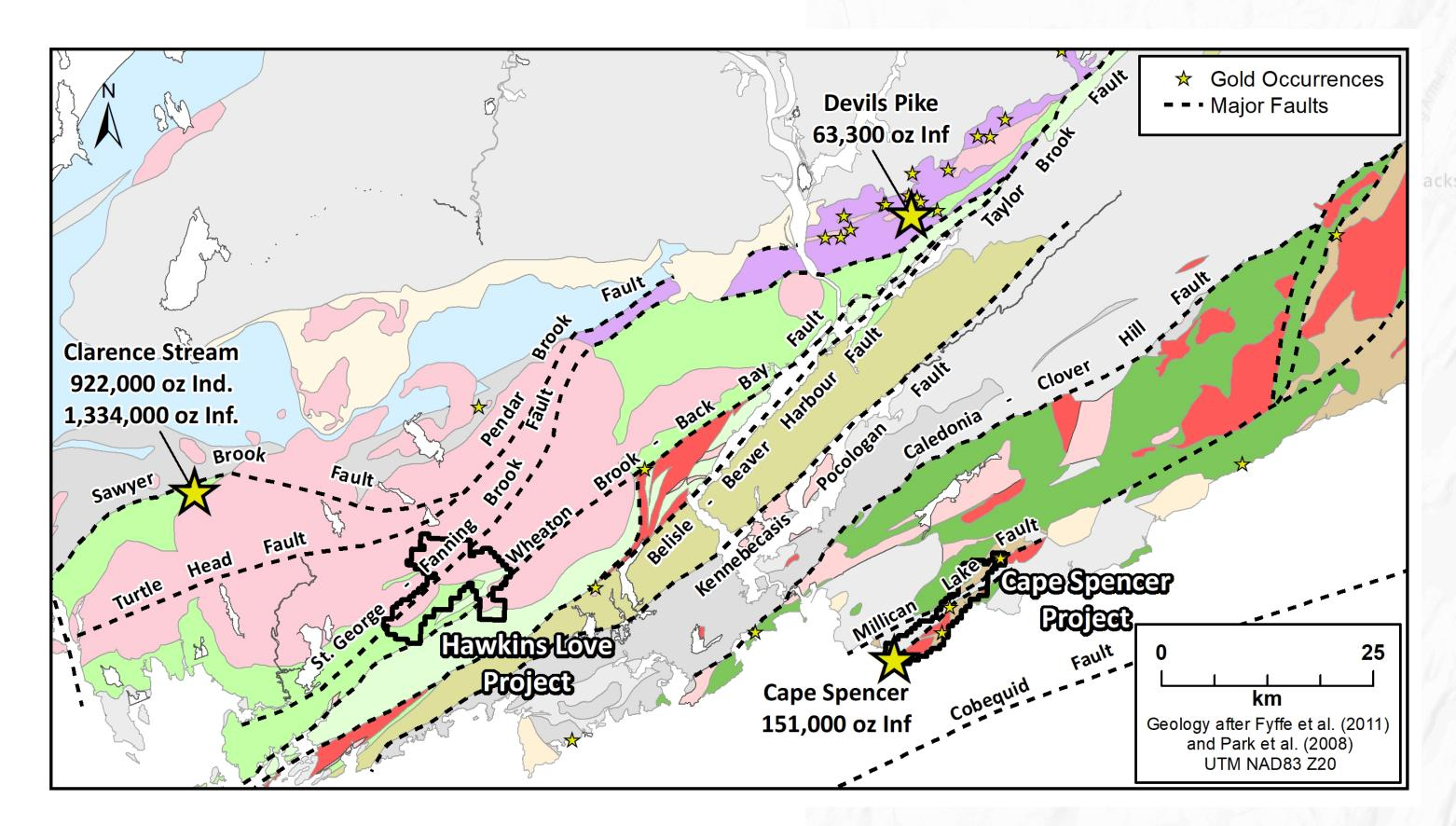
lackson's Arm

Reconnaissance rock and soil samples assaying up to 2.12 g/t gold and 380 ppb gold, respectively

Soil samples assaying up to 203 ppb gold and with 15 samples assaying greater than 50 ppb gold

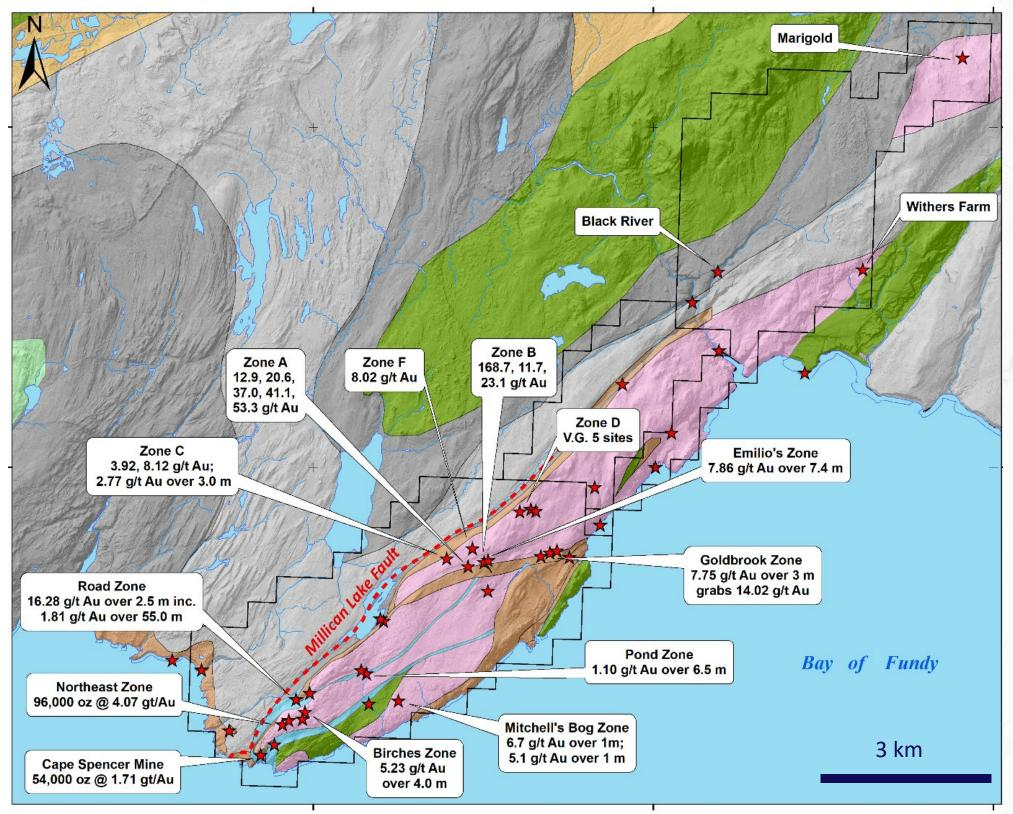
Pollards Point

Southern NB Regional Gold Potential





Cape Spencer Gold Project



15 km of strike along the Millican Lake Fault – a regional gold controlling structure

Shallow southeast dipping thrust faults create up to 4 distinct gold prospective ackson's Arm trends

Deformed and mineralized contacts between granite and younger sediments

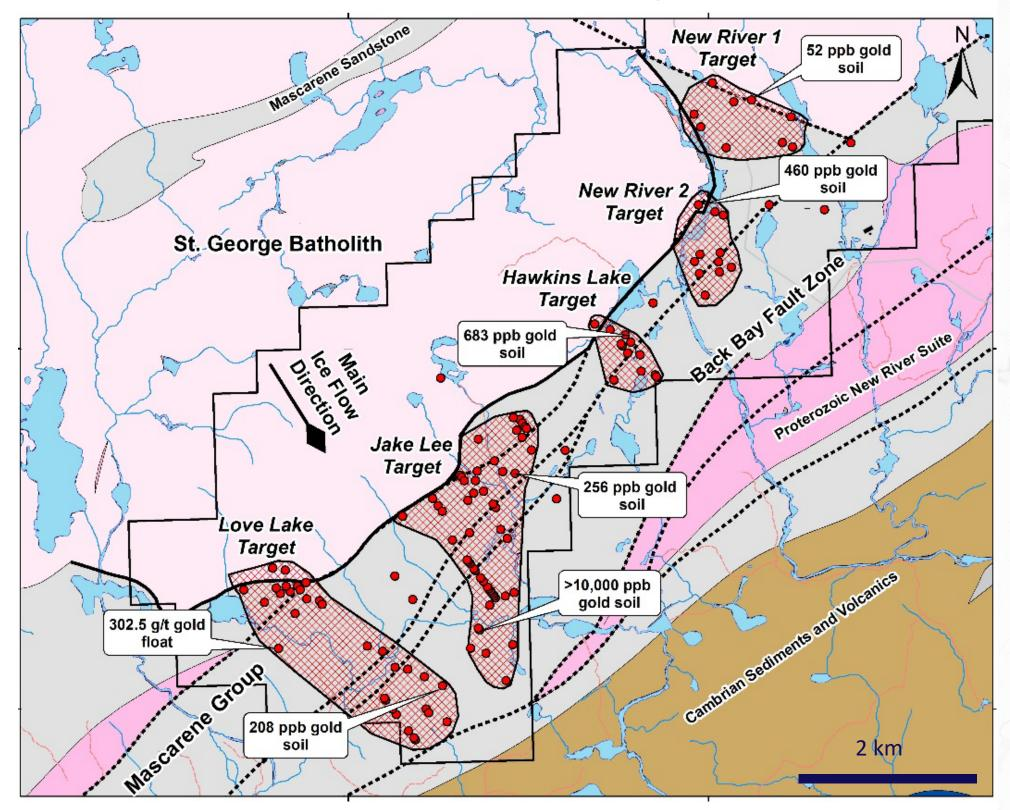
Project has been dormant since 2005 with most of the work conducted between 1982 and 1987

54,000 ounces Inferred (990,000 T @ 1.71 g/t Au) – Cape Spencer Mine

96,000 ounces Inferred (740,000 T @ 4.07 g/t Au) – Northeast Zone



Hawkins Love Gold Project



Similar geological environment to the nearby Clarence Stream Deposit - deformed sediments and volcanics adjacent to the St. George granite

523 m

9,155 hectares of prospective mineral lands Armalong a 10 kilometre extent of a regional-scale gold bearing structure - the Back Bay Fault

8 kilometre strike of anomalous soil and rock geochemistry along the Back Bay Fault

5 Target Areas defined during 2021 work 276 soil samples > 10 ppb gold and 21 samples > 50 ppb gold

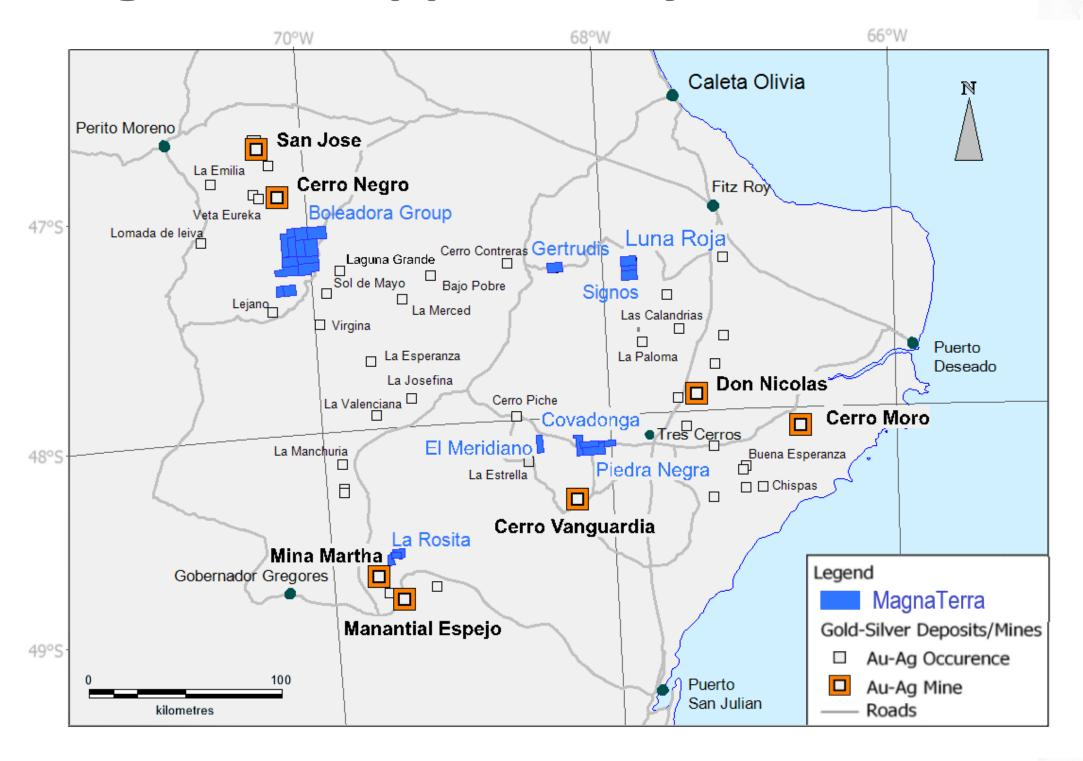
Pollards Point

Up to 10 g/t gold in soil!

Quartz vein boulders with visible gold assaying up to 302.5 g/t Au



Argentina Opportunity



115,000 Hectares



Deseado Massif- a prolific geological setting for low sulphidation epithermal Au and Ag deposits

Several Producing High-Grade Gold and Silver Mines

Boleadora Project optioned to Newmont

Epithermal gold environment 17 km along strike from Newmont Producing Cerro Negro Mine

Precious metal discovery at the Luna Roja Project



Key Investment Takeaways



District scale projects in top tier jurisdictions

Robust mineralized systems with multiple targets for new discovery and resource growth

Easily accessible (no camp) and well supported with infrastructure –power, water, etc.

Proven exploration and management team
Significant value creation upside

Pollards Point

Highly undervalued in current market environment



CONTACT US



Qualified Person and Technical Disclosure

The content of this presentation has been reviewed and approved by David A. Copeland, P. Geo., Chief Geologist with Anaconda Mining Inc., a "Qualified Person", under National Instrument 43-101 - Standard for Disclosure for Mineral Projects.

All drill core samples collected as part of Company drilling programs were collected using QA/QC protocols including the regular insertion of certified standards and blanks within each sample batch sent for analysis. Drill core, rock grab and soil samples were sent to Eastern Analytical Limited in Springdale, NL or ALS Global in North Vancouver, BC and analysed for Au by fire assay (30 g) with an AA finish. The QP has verified the quality and accuracy of the Company exploration data.

Mineral Resources are not Mineral Reserves and do not have demonstrated economic viability. All Mineral Resource Estimates were prepared in accordance with NI 43-101 and the CIM Standards (2014).

*The Mineral Resource Estimate quoted regarding the Great Northern Project refers to the technical report: "NI 43-101 Technical Report and Updated Mineral Resource Estimate on the Rattling Brook Gold Deposit, Great Northern Project, White Bay Area, Newfoundland, Canada", (the "Great Northern Report") with an effective date of January 23, 2019, and authored by Matthew Harrington, P.Geo. (Independent Qualified Person) and Michael Cullen, P.Geo. (Independent Qualified Person).

**The Mineral Resource Estimate quoted regarding the Cape Spencer Project refers to the technical report: "NI 43-101 Technical Report and Mineral Resource Estimate on The Cape Spencer Gold Deposit, Saint John County, New Brunswick, Canada", (the "Cape Spencer Report") with an effective date of January 23, 2019, and authored by Michael Cullen, P.Geo. (Independent Qualified Person), and Matthew Harrington, P.Geo. (Independent Qualified Person).

^The Historical Mineral Resource Estimate regarding the Viking Project (Thor Deposit) is taken from the technical report: "NI 43-101 Technical Report And Mineral Resource Estimate For The Thor Deposit, Viking Project, White Bay Area, Newfoundland and Labrador, Canada, Latitude 49o 42' N Longitude 57o 00' W" prepared for Anaconda Mining Inc. by David A. Copeland, P.Geo., Dr. Shane Ebert, P. Geo. and Gary Giroux, P. Eng. M.ASc., August 29, 2016. An Independent Qualified to classify this Historical Mineral Resource Estimate as current and Magna Terra is not considering this Mineral Resource Estimate to be current. Person has not carried out sufficient work



& Lewis Lawrick



905-301-9983



llawrick@magnaterraminerals.com

